





Table of Contents

USDA Map Layer	3
Association Fee Requirement	4
Country field Required	5
SqFt Heated Search added to Rental Search	
	6
Lat/Long Required	7

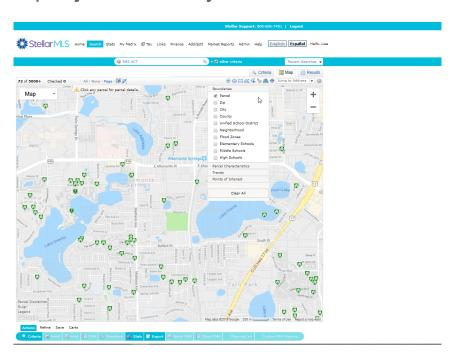
Stellar MLS October 21, 2019

US Department of Agriculture (USDA) Map Layer

- This layer highlights areas that are <u>not</u> eligible for USDA financing.
- The boundaries are updated annually

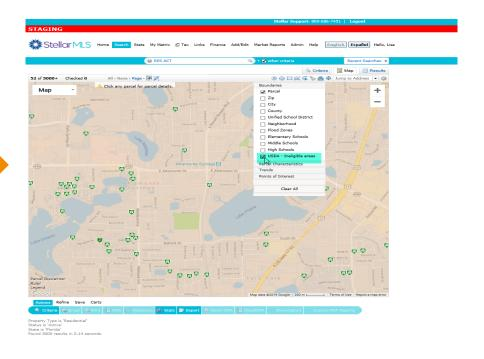
BEFORE:

Map layers currently available within Matrix



AFTER:

New USDA Ineligible Map Layer added.



Stellar MLS October 21, 2019 3

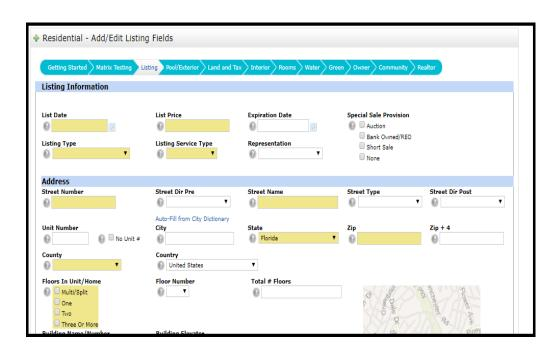
Country field Required

Country will now be a required field for all property types.

Requirement placed to increase data accuracy and integrity.

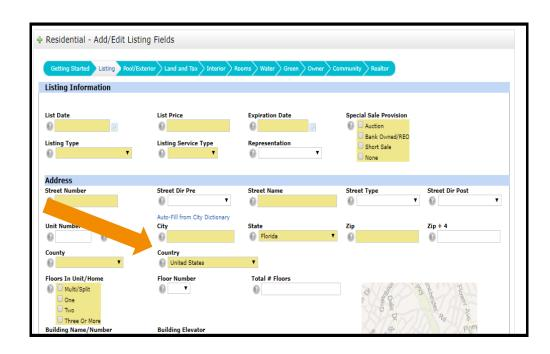
BEFORE:

Country not Required



AFTER:

Country Required



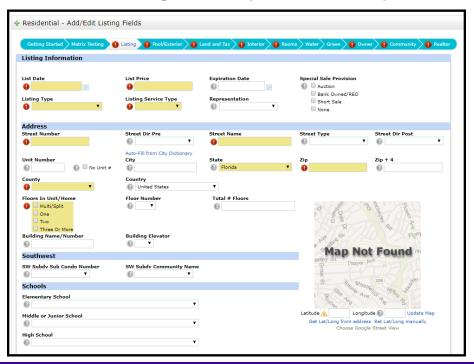
Stellar MLS October 21, 2019 4

Latitude/Longitude Now Required for all Property Types

- Requirement placed to increase data accuracy and integrity.
- Users will receive a warning if the Lat/Long entered is outside of Stellar MLS' coverage area.
- Users will not be able to upload their listing if the Latitude/Longitude fields are not filled.

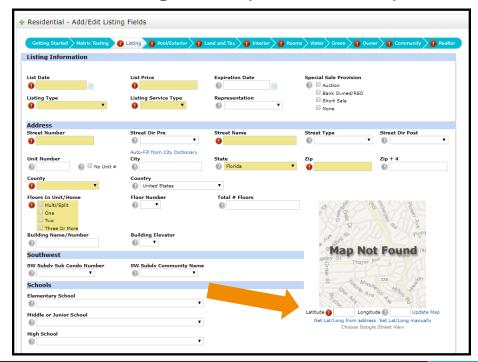
BEFORE:

Latitude/Longitude input – Not required



AFTER:

Latitude/Longitude input – Now required



Stellar MLS October 21, 2019 5



For Support:

EMAIL

support@StellarMLS.com

CALL

800-686-7451